Main Streets on Halsey Cross Section and Street Design Plan

PAC Meeting #1

February 02, 2023



Welcome and Introductions






Agenda

- Project Overview
- Project Team
- Project Schedule
- Meetings and Milestones
- Tech Memo #1: Plans and Policy Review
- Tech Memo #2: Cross Section Deficiencies and Needs
- Streetscape and Roadway Design Toolkit
- General Discussion
- Next Steps

Project Overview





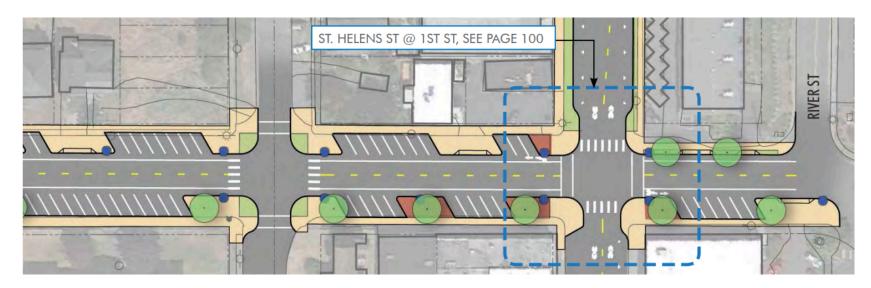
Project Background

- Since 2017, the cities of Fairview, Wood Village, and Troutdale have been collaborating to create a shared vision for NE Halsey Street from 201st Avenue to 257th Drive
- The Main Streets on Halsey project is a multi-jurisdiction, multi-phase project seeking to transform the three-mile stretch of NE Halsey Street into a "main street"
- The first two phases of the project are now complete. The goal of this third phase is to produce conceptual design plans for the corridor



Project Approach

- The Main Streets on Halsey Cross Section and Street Design Plan will:
 - Build on work conducted/input received in previous phases
 - Revise Multnomah County's street design standards
 - Develop 10% design plans for the project corridor
 - New cross sections and design plans will reflect the unique character of each community while providing continuity along the corridor



Project background

Main Streets:

- Provides focus of civic life and recognized as the town center
- Oldest part of town and frequently the central business district
- Interesting and inviting place to walk
- Economically important to the area, attracts people and businesses
- Usually several blocks in length, with compact, mixed-use development, and buildings close together and close to the street
- Short blocks, are interconnected with local street networks
- Sidewalks wide enough for pedestrians to walk side by side
- Usually include on-street parking.

Cross Sections

 Define key elements of the roadway - number and width of travel lanes, presence and width of median/turn lane, bicycle lanes, sidewalks, landscape strips, etc.

Project background















Project Team





Project Management Team (PMT)

- Melissa Johnston, City of Troutdale
- Sarah Seldon, City of Fairview
- Greg Dirks, City of Wood Village
- Eve Nilenders and Jessica Berry, Multnomah County
- · Lewis Kelley and Glen Bolen, Oregon Department of Transportation
- Matt Bell and Polina Polikakhina, Kittelson & Associates
- Andrew Holder and Mike Faha, Greenworks
- Mike Abbaté, Abbaté Designs
- Matt Hastie, MIG | APG
- Brandy Steffen, JLA

TAC and PAC

- Technical Advisory Committee (TAC)
 - Representatives of City, County, Region, and State agencies
 - Local transportation and emergency service providers
- Project Advisory Committee (PAC)
 - Local residents and property owners
 - Local business owners and operators
 - Representatives of local organizations (HC3, EMCTC)
 - Local school districts, local advocacy groups
- Key Roles and Responsibilities
 - Review draft project materials prior to TAC/PAC meetings
 - Attend TAC/PAC meetings and provide comments
 - Provide additional comments to PMT within one week
 - Participate in public events and encourage others

Project Schedule





Project Schedule

	3	

Project Management	Throughout	
Public and Agency Involvement Plan	Throughout	
Cross Section Deficiencies and Needs	October - February	
Public Event #1	February	
Alternatives Analysis	February - May	
Develop a Street Design Plan	May - September	
Adoption	Sept - November	



Meetings & Milestones





Meetings and Milestones



Cross Section
Deficiencies and Needs
(Today)

- PAC Meeting #1 / Public Event #1
- Tech Memo 1, 2, Toolkit

Alternatives Analysis (May 2023)

- PAC Meeting #2 / Public Event #2
- Tech Memo 3, 4

Street Design Plan (August 2023)

- PAC Meeting #3 / Public Event #3 / Public Hearing
- Tech Memo 5
- PAC Meeting Objectives: review and receive feedback on the project materials – the PAC is intended to serve as the voice of the community and the caretakers of the project goals and objectives

Meetings and Milestone



MAIN STREETS
ON HALSEY

FAIRVIEW - WOOD VILLAGE - TROUTDALE

Meeting Objectives





MAIN STREETS

- Background Document Review
- Project Equity Goals
- Project Objectives
- Other
 - Socio-Economic Conditions

- Background Document Review
 - Comprehensive Plans
 - Transportation System Plans
 - Street and Landscape Design Standards
 - Stormwater Design Guidelines
 - Designing Livable Streets and Trails Guide
 - Main Streets on Halsey Strategic Economic Action Plan
 - Main Streets on Halsey Site Readiness and Code Amendment
 - Halsey Branding Document

- Project Equity Goals
 - Identify populations early in the planning process
 - Engage existing community organizations
 - Include opportunities for input and stakeholder meetings
 - Evaluate the effectiveness of engagement and make changes
 - Develop strategies that are specifically designed to support mobility and address inequities in past planning efforts
 - Ensure planning process does not result in disproportionate negative impacts

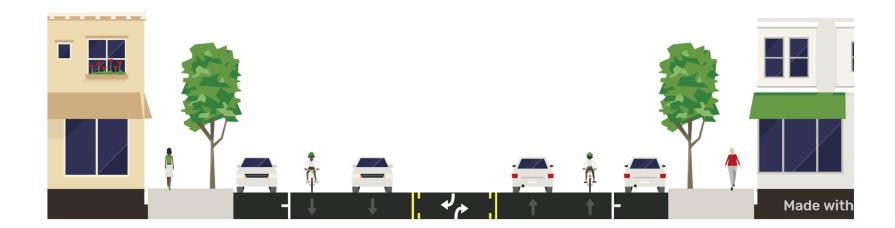
- Project Objectives
 - Create a cohesive Halsey streetscape and pedestrian environment that supports existing small businesses, attracts new businesses, and creates new jobs
 - Design Halsey Street to unite the three cities while also allowing each city to be distinguished in the ways they build community and drive economic development
 - Make Halsey Street safer, more accessible, and more visually attractive
 - Make public transit, walking, and biking in the Halsey Street corridor more appealing and safer
 - Improve the environment by reducing pollution, planting street trees, and using cost-efficient, sustainable landscaping treatments
 - Enhance bikeability and walkability by slowing vehicular traffic, improving intersections, and discouraging through traffic by trucks
 - Engage with local business owners and the public to broaden commitment and ongoing involvement in the corridor





- Street Design Standards
- Existing Conditions of the Right-of-Way
- Community Input
- Recommendations from Prior Plans
- Key Issues
- Cross Section Design Objectives

- Street Design Standards
 - NE Halsey Street is a Multnomah County facility, it is classified as a minor arterial, and it is considered *urban* within the three cities
 - The County's Design and Construction Manual identifies the street design standards for NE Halsey Street
 - The preferred cross-section includes 2 travel lanes, a median or center turn lane, bike lanes, sidewalks with planting strips. Parking may be allowed in fully developed areas

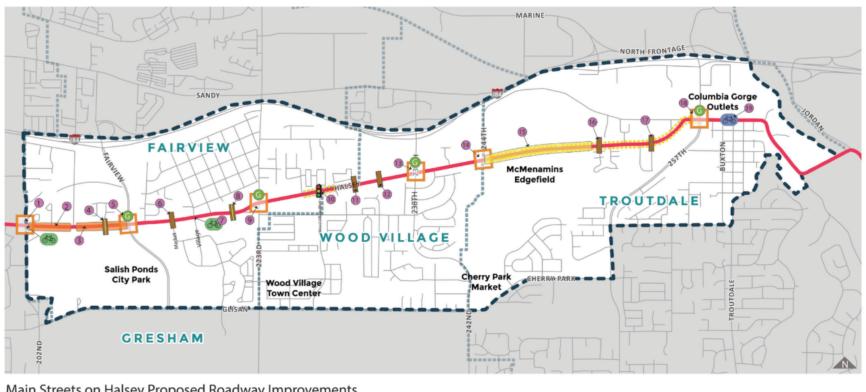


- Existing Conditions in the Right-of-Way
 - Natural Resources and Urban Design Elements
 - Natural resources and recreational opportunities
 - Architectural landmarks and urban spaces
 - Roadway Characteristics
 - Motor vehicle, pedestrian, bicycle, and transit facilities
 - Traffic operations and safety
 - Adjacent Land Uses
 - Residential, commercial, light industrial, public services
 - Vacant/undeveloped land, farming, destination resort
 - Zoning Requirements
 - Varies along the corridor
 - Residential, town center, village, neighborhood commercial, open space, downtown mixed-use

- Community Input
 - 2016 Community Visioning Workshop
 - Most people agree on several key themes:
 - Sidewalks, bike routes, and more crossings should be a priority
 - There should be a coordinated identity for Halsey Street
 - There should be coordinated regulations along Halsey street
 - The three cities should pool resources to fund major projects
 - 2020 Halsey Main Street Survey
 - Biggest issue
 - Unsafe pedestrian crossings, not enough places to eat, shop, hang out, and not enough parks and open space.
 - Key takeaways
 - Street and storefront amenities, such as awnings, seating, street lighting and safer pedestrian crossings are very important to most participants, whereas on-street parking and features to slow traffic speeds had mixed results.

Deficiencies and Needs

- Recommendations from Prior Plans
 - Main Streets on Halsey Strategic Economic Action Plan



Main Streets on Halsey Proposed Roadway Improvements

- Intersection improvement
- Proposed signalized intersection

Proposed pedestrian/bicylce crossing with refuge

- Gateway improvement, including signs and landscaping
- Proposed roadway striping and landscaping enhancements

Proposed sidewalk, lighting and crossing enhancements

Proposed pedestrian/bicylce crossing with refuge and RRFB

- Bicycle-specific safety enhancements
- Pedestrian-scale lighting
- Bicycle-specific parking facilities

- Key Issues
 - NE Halsey Street is a Multnomah County facility
 - There are many existing and well-established natural features and urban design elements along the corridor
 - There are consistent motor vehicle, pedestrian, bicycle, and transit facilities along most of the corridor
 - The community has been engaged on several occasions over the last several years on the form and function of NE Halsey Street
 - There have been several prior planning efforts for NE Halsey Street, each with their own recommendations
 - Funding for implementation of the planned improvements is uncertain

- Cross Section Design Objectives
 - 1. Provide transportation facilities and services that engage with adjacent land uses and natural features along the corridor
 - 2. Provide pedestrian and bicycle facilities that are continuous, comfortable, and engage with adjacent land uses.
 - 3. Provide safe and convenient pedestrian and bicycle crossings that enhance access to adjacent land uses.
 - Create pedestrian places and plazas at appropriate places along the corridor.
 - 5. Provide planting strips, bioswales, tree wells, and/or other facilities that accommodate street trees and other plantings.

- Cross Section Design Objectives
 - 6. Provide transit facilities that enhance access to local transit service.
 - 7. Provide amenities that reflect the context of the surrounding area and the needs of adjacent land uses
 - 8. Continue to allow for safe motor vehicle traffic and provide facilities that accommodate heavy truck traffic for deliveries to adjacent land uses
 - 9. Help to unify the corridor by reinforcing the proposed branding program of Halsey corridor through the three cities

Streetscape & Roadway Design Toolkit





Streetscape & Roadway Design Toolkit



MAIN STREETS
ON HALSEY

FAIRVIEW - WOOD VILLAGE - TROUTDALE


- Provides potential recommended improvements:
 - Traffic calming features
 - Intersection treatments
 - Pedestrian treatments
 - Pedestrian amenities
 - Bicycle facilities
 - Civic identity & wayfinding
 - Green street strategies

General Discussion





Next Steps





MAIN STREETS

Next Steps

- Provide additional feedback on the draft memos
 - Project documents available on the website:
 https://www.projectcomment.com/websites/86/pages/455
 - Provide your comments to Melissa Johnston by February 10th melissa.johnston@troutdaleoregon.gov
- Participate in Public Event #1 Please share the survey with your friends and neighbors

Blank





Blank





Blank





Main Streets on Halsey Cross Section and Street Design Plan

PAC Meeting #1

February 02, 2023



Welcome and Introductions






Agenda

- Project Overview
- Project Team
- Project Schedule
- Meetings and Milestones
- Tech Memo #1: Plans and Policy Review
- Tech Memo #2: Cross Section Deficiencies and Needs
- Streetscape and Roadway Design Toolkit
- General Discussion
- Next Steps

Project Overview






Project Background

- Since 2017, the cities of Fairview, Wood Village, and Troutdale have been collaborating to create a shared vision for NE Halsey Street from 201st Avenue to 257th Drive
- The Main Streets on Halsey project is a multi-jurisdiction, multi-phase project seeking to transform the three-mile stretch of NE Halsey Street into a "main street"
- The first two phases of the project are now complete. The goal of this third phase is to produce conceptual design plans for the corridor



Project Approach

- The Main Streets on Halsey Cross Section and Street Design Plan will:
 - Build on work conducted/input received in previous phases
 - Revise Multnomah County's street design standards
 - Develop 10% design plans for the project corridor
 - New cross sections and design plans will reflect the unique character of each community while providing continuity along the corridor



Project background

Main Streets:

- Provides focus of civic life and recognized as the town center
- Oldest part of town and frequently the central business district
- Interesting and inviting place to walk
- Economically important to the area, attracts people and businesses
- Usually several blocks in length, with compact, mixed-use development, and buildings close together and close to the street
- Short blocks, are interconnected with local street networks
- Sidewalks wide enough for pedestrians to walk side by side
- Usually include on-street parking.

Cross Sections

 Define key elements of the roadway - number and width of travel lanes, presence and width of median/turn lane, bicycle lanes, sidewalks, landscape strips, etc.

Project background















Project Team





Project Management Team (PMT)

- Melissa Johnston, City of Troutdale
- Sarah Seldon, City of Fairview
- Greg Dirks, City of Wood Village
- Eve Nilenders and Jessica Berry, Multnomah County
- · Lewis Kelley and Glen Bolen, Oregon Department of Transportation
- Matt Bell and Polina Polikakhina, Kittelson & Associates
- Andrew Holder and Mike Faha, Greenworks
- Mike Abbaté, Abbaté Designs
- Matt Hastie, MIG | APG
- Brandy Steffen, JLA

TAC and PAC

- Technical Advisory Committee (TAC)
 - Representatives of City, County, Region, and State agencies
 - Local transportation and emergency service providers
- Project Advisory Committee (PAC)
 - Local residents and property owners
 - Local business owners and operators
 - Representatives of local organizations (HC3, EMCTC)
 - Local school districts, local advocacy groups
- Key Roles and Responsibilities
 - Review draft project materials prior to TAC/PAC meetings
 - Attend TAC/PAC meetings and provide comments
 - Provide additional comments to PMT within one week
 - Participate in public events and encourage others

Project Schedule





Project Schedule

	3	

Project Management	Throughout	
Public and Agency Involvement Plan	Throughout	
Cross Section Deficiencies and Needs	October - February	
Public Event #1	February	
Alternatives Analysis	February - May	
Develop a Street Design Plan	May - September	
Adoption	Sept - November	



Meetings & Milestones





Meetings and Milestones



Cross Section
Deficiencies and Needs
(Today)

- PAC Meeting #1 / Public Event #1
- Tech Memo 1, 2, Toolkit

Alternatives Analysis (May 2023)

- PAC Meeting #2 / Public Event #2
- Tech Memo 3, 4

Street Design Plan (August 2023)

- PAC Meeting #3 / Public Event #3 / Public Hearing
- Tech Memo 5
- PAC Meeting Objectives: review and receive feedback on the project materials – the PAC is intended to serve as the voice of the community and the caretakers of the project goals and objectives

Meetings and Milestone



MAIN STREETS
ON HALSEY

FAIRVIEW - WOOD VILLAGE - TROUTDALE

Meeting Objectives





MAIN STREETS

- Background Document Review
- Project Equity Goals
- Project Objectives
- Other
 - Socio-Economic Conditions

- Background Document Review
 - Comprehensive Plans
 - Transportation System Plans
 - Street and Landscape Design Standards
 - Stormwater Design Guidelines
 - Designing Livable Streets and Trails Guide
 - Main Streets on Halsey Strategic Economic Action Plan
 - Main Streets on Halsey Site Readiness and Code Amendment
 - Halsey Branding Document

- Project Equity Goals
 - Identify populations early in the planning process
 - Engage existing community organizations
 - Include opportunities for input and stakeholder meetings
 - Evaluate the effectiveness of engagement and make changes
 - Develop strategies that are specifically designed to support mobility and address inequities in past planning efforts
 - Ensure planning process does not result in disproportionate negative impacts


- Project Objectives
 - Create a cohesive Halsey streetscape and pedestrian environment that supports existing small businesses, attracts new businesses, and creates new jobs
 - Design Halsey Street to unite the three cities while also allowing each city to be distinguished in the ways they build community and drive economic development
 - Make Halsey Street safer, more accessible, and more visually attractive
 - Make public transit, walking, and biking in the Halsey Street corridor more appealing and safer
 - Improve the environment by reducing pollution, planting street trees, and using cost-efficient, sustainable landscaping treatments
 - Enhance bikeability and walkability by slowing vehicular traffic, improving intersections, and discouraging through traffic by trucks
 - Engage with local business owners and the public to broaden commitment and ongoing involvement in the corridor





- Street Design Standards
- Existing Conditions of the Right-of-Way
- Community Input
- Recommendations from Prior Plans
- Key Issues
- Cross Section Design Objectives

- Street Design Standards
 - NE Halsey Street is a Multnomah County facility, it is classified as a minor arterial, and it is considered *urban* within the three cities
 - The County's Design and Construction Manual identifies the street design standards for NE Halsey Street
 - The preferred cross-section includes 2 travel lanes, a median or center turn lane, bike lanes, sidewalks with planting strips. Parking may be allowed in fully developed areas




- Existing Conditions in the Right-of-Way
 - Natural Resources and Urban Design Elements
 - Natural resources and recreational opportunities
 - Architectural landmarks and urban spaces
 - Roadway Characteristics
 - Motor vehicle, pedestrian, bicycle, and transit facilities
 - Traffic operations and safety
 - Adjacent Land Uses
 - Residential, commercial, light industrial, public services
 - Vacant/undeveloped land, farming, destination resort
 - Zoning Requirements
 - Varies along the corridor
 - Residential, town center, village, neighborhood commercial, open space, downtown mixed-use

- Community Input
 - 2016 Community Visioning Workshop
 - Most people agree on several key themes:
 - Sidewalks, bike routes, and more crossings should be a priority
 - There should be a coordinated identity for Halsey Street
 - There should be coordinated regulations along Halsey street
 - The three cities should pool resources to fund major projects
 - 2020 Halsey Main Street Survey
 - Biggest issue
 - Unsafe pedestrian crossings, not enough places to eat, shop, hang out, and not enough parks and open space.
 - Key takeaways
 - Street and storefront amenities, such as awnings, seating, street lighting and safer pedestrian crossings are very important to most participants, whereas on-street parking and features to slow traffic speeds had mixed results.

Deficiencies and Needs

- Recommendations from Prior Plans
 - Main Streets on Halsey Strategic Economic Action Plan



Main Streets on Halsey Proposed Roadway Improvements

- Intersection improvement
- Proposed signalized intersection

Proposed pedestrian/bicylce crossing with refuge

- Gateway improvement, including signs and landscaping
- Proposed roadway striping and landscaping enhancements

Proposed sidewalk, lighting and crossing enhancements

Proposed pedestrian/bicylce crossing with refuge and RRFB

- Bicycle-specific safety enhancements
- Pedestrian-scale lighting
- Bicycle-specific parking facilities

- Key Issues
 - NE Halsey Street is a Multnomah County facility
 - There are many existing and well-established natural features and urban design elements along the corridor
 - There are consistent motor vehicle, pedestrian, bicycle, and transit facilities along most of the corridor
 - The community has been engaged on several occasions over the last several years on the form and function of NE Halsey Street
 - There have been several prior planning efforts for NE Halsey Street, each with their own recommendations
 - Funding for implementation of the planned improvements is uncertain

- Cross Section Design Objectives
 - 1. Provide transportation facilities and services that engage with adjacent land uses and natural features along the corridor
 - 2. Provide pedestrian and bicycle facilities that are continuous, comfortable, and engage with adjacent land uses.
 - 3. Provide safe and convenient pedestrian and bicycle crossings that enhance access to adjacent land uses.
 - Create pedestrian places and plazas at appropriate places along the corridor.
 - 5. Provide planting strips, bioswales, tree wells, and/or other facilities that accommodate street trees and other plantings.

- Cross Section Design Objectives
 - 6. Provide transit facilities that enhance access to local transit service.
 - 7. Provide amenities that reflect the context of the surrounding area and the needs of adjacent land uses
 - Continue to allow for safe motor vehicle traffic and provide facilities that accommodate heavy truck traffic for deliveries to adjacent land uses
 - 9. Help to unify the corridor by reinforcing the proposed branding program of Halsey Parkway through the three cities

Streetscape & Roadway Design Toolkit





Streetscape & Roadway Design Toolkit



MAIN STREETS
ON HALSEY

FAIRVIEW - WOOD VILLAGE - TROUTDALE


- Provides potential recommended improvements:
 - Traffic calming features
 - Intersection treatments
 - Pedestrian treatments
 - Pedestrian amenities
 - Bicycle facilities
 - Civic identity & wayfinding
 - Green street strategies

General Discussion





Next Steps





MAIN STREETS

Next Steps

- Provide additional feedback on the draft memos
 - Project documents available on the website:
 https://www.projectcomment.com/websites/86/pages/455
 - Provide your comments to Melissa Johnston by February 10th melissa.johnston@troutdaleoregon.gov
- Participate in Public Event #1 Please share the survey with your friends and neighbors

Blank





Blank





Blank






Main Streets on Halsey Cross Section and Street Design Plan

TAC Meeting #1

February 02, 2023



Welcome and Introductions





Agenda

- Project Overview
- Project Team
- Project Schedule
- Meetings and Milestones
- Tech Memo #1: Plans and Policy Review
- Tech Memo #2: Cross Section Deficiencies and Needs
- Streetscape and Roadway Design Toolkit
- General Discussion
- Next Steps

Project Overview





Project Background

- Since 2017, the cities of Fairview, Wood Village, and Troutdale have been collaborating to create a shared vision for NE Halsey Street from 201st Avenue to 257th Drive
- The Main Streets on Halsey project is a multi-jurisdiction, multi-phase project seeking to transform the three-mile stretch of NE Halsey Street into a "main street"
- The first two phases of the project are now complete. The goal of this third phase is to produce conceptual design plans for the corridor



MAIN STREETS

FAIRVIEW - WOOD VILLAGE - TROUTDALE

Project Approach

- The Main Streets on Halsey Cross Section and Street Design Plan will:
 - Build on work conducted/input received in previous phases
 - Revise Multnomah County's street design standards
 - Develop 10% design plans for the project corridor
 - New cross sections and design plans will reflect the unique character of each community while providing continuity along the corridor

Project Team





Project Management Team (PMT)

- Melissa Johnston, City of Troutdale
- Sarah Seldon, City of Fairview
- Greg Dirks, City of Wood Village
- Eve Nilenders and Jessica Berry, Multnomah County
- · Lewis Kelley and Glen Bolen, Oregon Department of Transportation
- Matt Bell and Polina Polikakhina, Kittelson & Associates
- Andrew Holder and Mike Faha, Greenworks
- Mike Abbaté, Abbaté Designs
- Matt Hastie, MIG | APG
- Brandy Stephen, JLA

TAC and PAC

- Technical Advisory Committee (TAC)
 - Representatives of City, County, Region, and State agencies
 - Local transportation and emergency service providers
- Project Advisory Committee (PAC)
 - Local residents and property owners
 - Local business owners and operators
 - Representatives of local organizations (HC3, EMCTC)
 - Local school districts, local advocacy groups
 - Planning Commissions and City Councils of the three cities
- Key Roles and Responsibilities
 - Review draft project materials prior to TAC/PAC meetings
 - Attend TAC/PAC meetings and provide comments
 - Provide additional comments to PMT within one week
 - Participate in public events and encourage others

Project Schedule





Project Schedule

Project Management	Throughout
Public and Agency Involvement Plan	Throughout
Cross Section Deficiencies and Needs	October - February
Public Event #1	February
Alternatives Analysis	February - May
Develop a Street Design Plan	May - September
Adoption	Sept - November



Meetings & Milestones







Cross Section
Deficiencies and Needs
(Today)

- TAC Meeting #1 / Public Event #1
- Tech Memo 1, 2, Toolkit

Alternatives Analysis (May 2023)

- TAC Meeting #2 / Public Event #2
- Tech Memo 2,3

Street Design Plan (August 2023)

- TAC Meeting #3 / Public Event #3 / Public Hearing
- Tech Memo 5







MAIN STREETS

FAIRVIEW - WOOD VILLAGE - TROUTDALE

- Background Document Review
- Project Equity Goals
- Project Objectives
- Other
 - Socio-Economic Conditions

- Background Document Review
 - Comprehensive Plans
 - Transportation System Plans
 - Street and Landscape Design Standards
 - Stormwater Design Guidelines
 - Designing Livable Streets and Trails Guide
 - Main Streets on Halsey Strategic Economic Action Plan
 - Main Streets on Halsey Site Readiness and Code Amendment
 - Halsey Branding Document

MAIN STREETS

- Project Equity Goals
 - Identify populations early in the planning process
 - Engage existing community organizations
 - Include opportunities for input and stakeholder meetings
 - Evaluate the effectiveness of engagement and make changes
 - Develop strategies that are specifically designed to support mobility and address inequities in past planning efforts
 - Ensure planning process does not result in disproportionate negative impacts

AIRVIEW - WOOD VILLAGE - TROUTDALI

Plans and Policy Review

Project Objectives

- Create a cohesive Halsey streetscape and pedestrian environment that supports existing small businesses, attracts new businesses, and creates new jobs
- Design Halsey Street to unite the three cities while also allowing each city to be distinguished in the ways they build community and drive economic development
- Make Halsey Street safer, more accessible, and more visually attractive
- Make public transit, walking, and biking in the Halsey Street corridor more appealing and safer
- Improve the environment by reducing pollution, planting street trees, and using cost-efficient, sustainable landscaping treatments
- Enhance bikeability and walkability by slowing vehicular traffic, improving intersections, and discouraging through traffic by trucks
- Engage with local business owners and the public to broaden commitment and ongoing involvement in the corridor

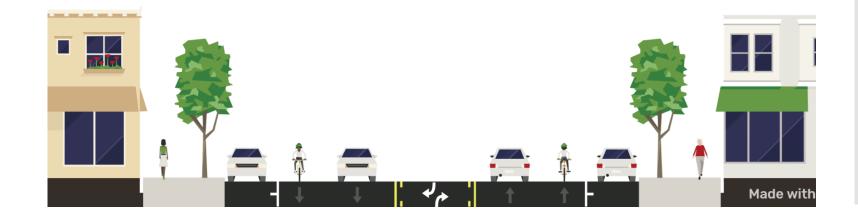




- Street Design Standards
- Existing Conditions of the Right-of-Way
- Community Input
- Recommendations from Prior Plans
- Key Issues
- Cross Section Design Objectives

MAIN STREETS ON HALSEY FAIRVIEW - WOOD VILLAGE - TROUTDALE

- Street Design Standards
 - NE Halsey Street is a Multnomah County facility, it is classified as a minor arterial, and it is considered *urban* within the three cities
 - The County's Design and Construction Manual identifies the street design standards for NE Halsey Street
 - The preferred cross-section includes 3 travel lanes, a median or center turn lane, bike lanes, sidewalks with planting strips. Parking may be allowed in fully developed areas



MAIN STREETS ON HALSEY FAIRVIEW - WOOD VILLAGE - TROUTDALE

- Existing Conditions in the Right-of-Way
 - Natural Resources and Urban Design Elements
 - Natural resources and recreational opportunities
 - Architectural landmarks and urban spaces
 - Roadway Characteristics
 - Motor vehicle, pedestrian, bicycle, and transit facilities
 - Traffic operations and safety
 - Adjacent Land Uses
 - Residential, commercial, light industrial, public services
 - Vacant/undeveloped land, farming, destination resort
 - Zoning Requirements
 - Varies along the corridor
 - Residential, town center, village, neighborhood commercial, open space, downtown mixed-use

Deficiencies and Needs

Community Input

- 2016 Community Visioning Workshop
 - Most people agree on several key themes:
 - Sidewalks, bike routes, and more crossings should be a priority
 - There should be a coordinated identity for Halsey Street
 - There should be coordinated regulations along Halsey street
 - The three cities should pool resources to fund major projects

Halsey Main Street Survey

- Biggest issue
 - Unsafe pedestrian crossings, not enough places to eat, shop, hang out, and not enough parks and open space.
- Key takeaways
 - Street and storefront amenities, such as awnings, seating, street lighting and safer pedestrian crossings are very important to most participants, whereas on-street parking and features to slow traffic speeds had mixed results.

MAIN STREETS

FAIRVIEW - WOOD VILLAGE - TROUTDALE

Deficiencies and Needs

Recommendations from Prior Plans

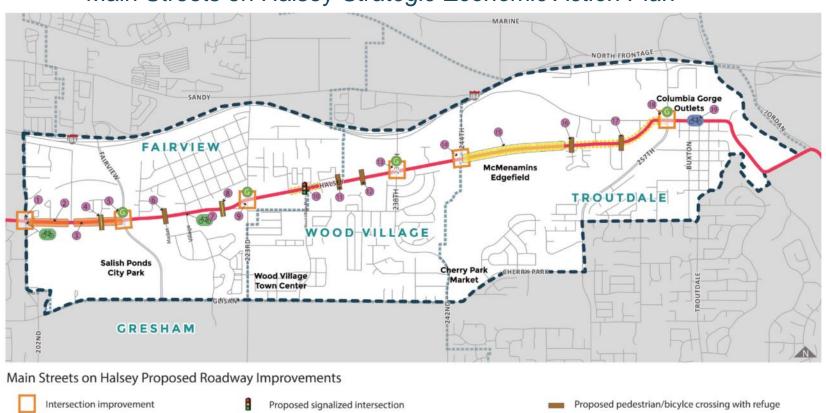
Gateway improvement, including

Bicycle-specific parking facilities

Bicycle-specific safety enhancements

signs and landscaping

Main Streets on Halsey Strategic Economic Action Plan



Proposed roadway striping and landscaping enhancements

Proposed sidewalk, lighting and crossing enhancements

Pedestrian-scale lighting

Proposed pedestrian/bicylce crossing with refuge and RRFB

MAIN STREET: ON HALSEY FAIRVIEW - WOOD VILLAGE - TROUTDALE

- Key Issues
 - NE Halsey Street is a Multnomah County facility
 - There are many existing and well-established natural features and urban design elements along the corridor
 - There are consistent motor vehicle, pedestrian, bicycle, and transit facilities along most of the corridor
 - The community has been engaged on several occasions over the last several years on the form and function of NE Halsey Street
 - There have been several prior planning efforts for NE Halsey Street, each with their own recommendations
 - Funding for implementation of the planned improvements is uncertain

MAIN STREETS ON HALSEY FAIRVIEW - WOOD VILLAGE - TROUTDALE

- Cross Section Design Objectives
 - 1. Provide transportation facilities and services that engage with adjacent land uses and natural features along the corridor
 - 2. Provide pedestrian and bicycle facilities that are continuous, comfortable, and engage with adjacent land uses.
 - 3. Provide safe and convenient pedestrian and bicycle crossings that enhance access to adjacent land uses.
 - Create pedestrian places and plazas at appropriate places along the corridor.
 - 5. Provide planting strips, bioswales, tree wells, and/or other facilities that accommodate street trees and other plantings.

- Cross Section Design Objectives
 - 6. Provide transit facilities that enhance access to local transit service.
 - 7. Provide amenities that reflect the context of the surrounding area and the needs of adjacent land uses
 - 8. Continue to allow for safe motor vehicle traffic and provide facilities that accommodate heavy truck traffic for deliveries to adjacent land uses
 - 9. Help to unify the corridor by reinforcing the proposed branding program of Halsey Parkway through the three cities

Streetscape & Roadway Design Toolkit





Streetscape & Roadway Design Toolkit



- Provides potential recommended improvements:
 - Traffic calming features
 - Intersection treatments
 - Pedestrian treatments
 - Pedestrian amenities
 - Bicycle facilities
 - Civic identity & wayfinding
 - Green street strategies



General Discussion





Next Steps





MAIN STREETS

FAIRVIEW - WOOD VILLAGE - TROUTDALE

Next Steps

- Provide additional feedback on the draft memos
 - Project documents available on the website: https://www.projectcomment.com/websites/86/pages/455
 - Provide your comments to Melissa Johnston by February 10th melissa.johnston@troutdaleoregon.gov
- Participate in Public Event #1 Please share the survey with your friends and neighbors